

**FISHERMENS INFORMATION ON OFFSHORE** 

Trafikhavnskaj 19 DK-6700 Esbjerg

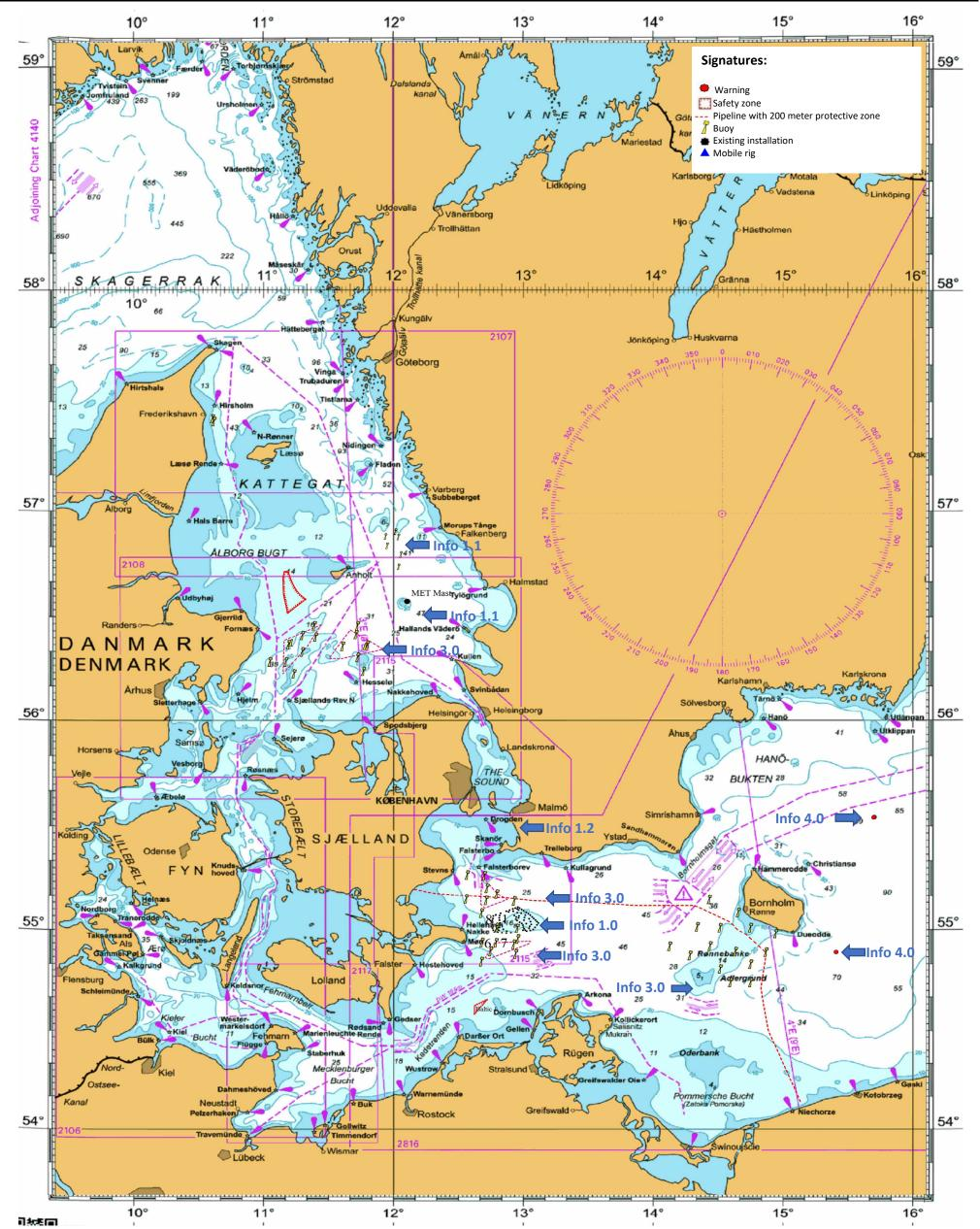
E-Mail: fish.info@foga.dk Web page: www.foga.dk

# **BALTIC SEA ACTIVITIES**

Week 8

Februar 22, 2024

FOGA ApS has on basis of information received from offshore operators in the Baltic Sea prepared the following newsletter describing present activities:





**FOGA ApS FISHERMENS INFORMATION ON OFFSHORE ACTIVITIES** FOGA ApS has on basis of information received from offshore operators at the Baltic Sea prepared the following newsletter describing present activities:

Trafikhavnskaj 19 DK-6700 Esbjerg +45 75 45 11 44 Tel.:

E-Mail: fish.info@foga.dk Web page:

# **BALTIC SEA ACTIVITIES**

**Update of information** Week 8

February 22 - 28, 2024

Next FOGA Info to be distributed, February 29, 2024



Within the windfarm a seaweed farm has been established. The site is marked by 4 yellow buoys. The lines and buoys are in the surface in the seaweed farm at Danish Kriegers Flak and navigation within the marked area should be avoided.

1, 54°58.89473502'N, 012°47.69797624'E 6, 54°58.54310618'N, 012°47.36581880'E 7, 54°58.64355668'N, 012°47.20962837'E 8, 54°58.79427409'N, 012°47.85416315'E

# VATTENFALL —

The offshore windfarm Danish Kriegers Flak is situated in the Danish part of the Baltic Sea. The Crew Transfer Vessels (CTV) TRAVELLER and BOLDER (24/7) operate in the Kriegers Flak area.

Vattenfall OCC Marine Coordination Centre is in operation 24/7 and can be contacted by VHF CH 16 and 10, as well MCC can be contacted via duty-phone no.: +45 32 240 243. Vattenfall OCC (MCC) is monitoring the traffic in the area of all Vattenfall OWF.

The cable is surrounded by a protection zone of 200m on each side of the cable pursuant to Danish Maritime Authority Order no. 939 of 27 November 1992 on Protection of Submarine Cables and Pipelines. Within the protection zone anchoring, dredging, boulder removal, and any use of equipment being dragged across the seabed will be prohibited.

A buoy, with equipment for mussel spat collection in the water column, has been deployed. The buoy is deployed at the following position: 54.58.601'N - 12.47.286'E

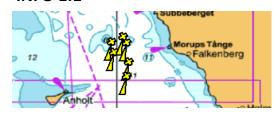








### **INFO 1.1**



Station	Lat	Long
KS1	56,85243	11,93293
KS2	56,8498	12,03168
KS3	56,80908	11,94408
KS4	56,76895	12,04957
KS5	56,7102	12,03213

Vattenfall have deployed a wave buoy as well as a guard buoy in Kattegat, were the Kattegat Syd Wind Farm is planned. The

C POD

buoys are deployed at below mentioned positions:

Wave bouy:

KAYD 56° 52 .415′N - 12° 00.458′E

Guard buoy:

KAYD 56° 52 .490'N - 12° 00.600'E

Both buoys has a yellow light with 5 flashes every 20 sec. with a range of 3 NM: FI(5) Y 20s

Mariners are requested to keep clear of the buoys.

C-POD stations: On the below mentioned positions Vattenfall have 5 C-POD stations deployed (KS1-KS5) marked with yellow buoys.



The navigation light of the MET Mast is out of service. On the position: 56°33.7N - 012°06.3E a MET mast is situated on a platform 7 m above mean sea level. The complete height of both mast and platform is approx. 120 m above mean sea level. The construction can be seen at the photo.









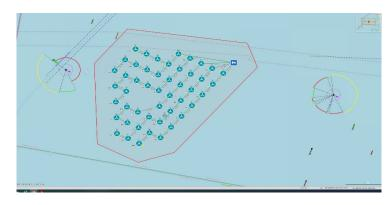
# **INFO 1.2**



The offshore windfarm Lillgrund is located approx. 10 km off the coast of Southern Sweden, just South of the Öresund Bridge.

The Crew Transfer Vessel (CTV) **BRINGER** operates in the Lillgrund area.





Vattenfall OCC Marine Coordination Centre is in operation 24/7 and can be contacted by VHF CH 16 and 10, as well MCC can be contacted via duty-phone no.: +45 32 240 243.

Vattenfall OCC (MCC) is monitoring the traffic in the area of all Vattenfall OWF.

# **INFO 2.0**

# Vessel positions:

The vessel **ARNE TISELIUS** is conducting environmental surveys in the Baltic Sea.

The vessel FORTUNA PUFFIN is conducting environmental surveys in the Baltic Sea.

The vessel **SØLØVEN** is acting as guard vessel in the Baltic Sea.

The vessel **HYDROGRAF** is conducting environmental surveys in the Baltic Sea.











FOGA ApS
FISHERMENS
INFORMATION
ON OFFSHORE
ACTIVITIES

Trafikhavnskaj 19 DK-6700 Esbjerg Tel.: +45 75 45 11 44

E-Mail: fish.info@foga.dk Web page: www.foga.dk

# BALTIC SEA ACTIVITIES

FOGA ApS has on basis of information received from offshore operators at the Baltic Sea prepared the following newsletter describing present activities:

**Update of information Week 8** 

February 22 - 28, 2024

Next FOGA Info to be distributed, February 29, 2024

**INFO 3.0** 

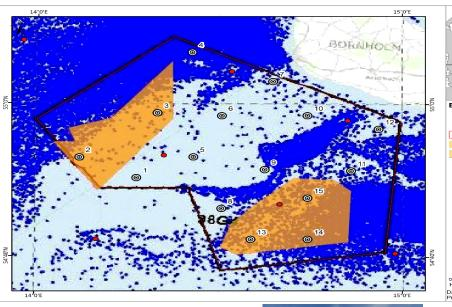
# Bornholm Ranne Rennebahke 14 Addergrand 70


## **ENERGINET**

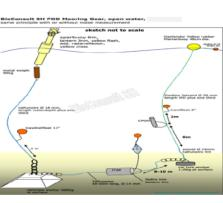
During the coming year Energinet will be carrying out metrological and oceanographic measurements Southwest and West of Bornholm, where offshore windfarms are to be located.




Energinet has deployed 15 C-POD stations in the area around the two designated areas for the two new wind farm areas approx. 20 km Southwest and South of Rønne. The C-POD stations have been selected to cover the entire area, so that it can be investigated how the marine mammals use the area. The C-POD stations will be in operation for 24 months to cover all seasons and variations between years. The stations will be serviced midseason to guarantee one month of data per season. The stations and the individual C-PODS are equipped with GPS locating equipment so that they can be located in the event of their disappearance.









Station DD°MM) DD°MM) DD	DD)
1 54° 50.34' N 14° 16.46' E 54	1,8390118 14,2743266
2 54° 52.97' N 14° 07.06' E 54	4,8829094 14,1176595
3 54° 58.82' N 14° 19.80' E 54	4,9804015 14,3300611
4 55° 06.77' N 14° 25.42' E 5!	5,1128945 14,4236763
5 54° 53.09' N 14° 25.76' E 54	4,8847734 14,4293883
6 54° 58.50' N 14° 30.37' E 54	4,9749764 14,5062260
7 55° 02.99' N 14° 38.76' E 5!	5,0498894 14,6459452
8 54° 46.37' N 14° 30.42' E 54	4,7727805 14,5070071
9 54° 51.47' N 14° 37.47' E 54	4,8577788 14,6244922
10 54° 58.54' N 14° 44.43' E 54	4,9757019 14,7405676
11 54° 51.32' N 14° 51.62' E 54	4,8553234 14,8602665
12 54° 56.77' N 14° 56.13' E 54	4,9461062 14,9355779
13 54° 42.34' N 14° 35.23' E 54	4,7056757 14,5871000
14 54° 42.37' N 14° 44.54' E 54	4,7061050 14,7422912
15 54° 47.76' N 14° 44.50' E 54	4,7959720 14,7417198

 Description
 Longitude
 Latitude

 LiDAR buoy 3
 14°21.34' E
 54°59.69' N

 LiDAR buoy 4
 14°35.29' E
 54°43.02' N

 Salinity and
 14°35.24' E
 54°42.97' N

 temperature string





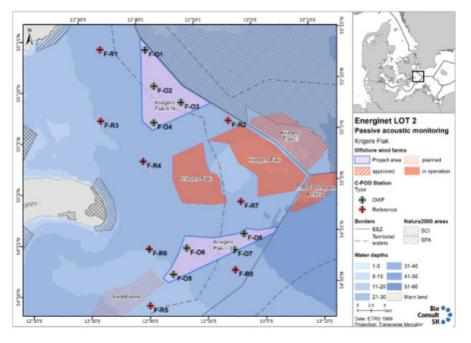
The vessel **GEO OCEAN IV** is performing survey tasks at Kriegers Flak.

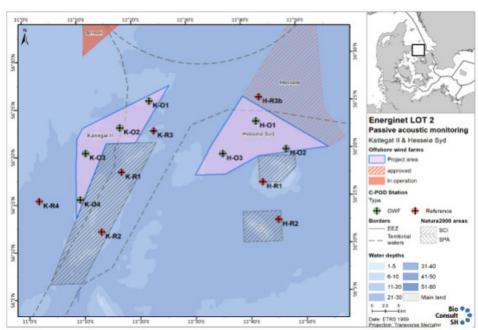
The vessel **GEOOCEAN VI** is expected to start a ROV survey campaign at Kriegers Flak from Saturday and onwards.

1			
	9	55° 15.289' N	012° 20.504' N
	10	55° 14.426' N	012° 42.446′ N
	11	55° 08.757' N	012° 41.739' N
G	12	55° 09.618' N	012° 19.849' N
	13	54° 54.639' N	012° 48.054' N
0	14	54° 54.776' N	012° 31.389' N
	15	55° 10.842' N	012° 31.738' N
	16	55° 10.702' N	012° 48.515' N

1: Kattegat II	2: Hesselø Syd	3: Krigers Flak II Nord	4: Kriegers Flak II Syd
56°27.182'N, 011°26.513'E	56°25.711'N, 011°39.922'E	55°14.829'N, 12°40.754'E	54°55.018'N, 13°02.111'E
56°22.647'N, 011°09.375'E	56°20.157'N, 011°55.063'E	55°08.123'N, 12°52.360'E	54°50.715'N, 12°43.424'E
56°13.298'N, 011°08.839'E	56°17.609'N, 011°36.317'E	55°05.714'N, 12°42.013'E	54°53.725'N, 12°45.553'E
56°21.118'N, 011°20.251'E	56°17.666'N, 011°30.117'E	55°06.685'N, 12°40.304'E	54°55.326'N, 12°56.524'E

Energinet has deployed a number of CPOD stations in the areas 1 - 4.







FOGA ApS FISHERMENS INFORMATION ON OFFSHORE ACTIVITIES Trafikhavnskaj 19 DK-6700 Esbjerg Tel.: +45 75 45 11 44

E-Mail: fish.info@foga.dk Web page: www.foga.dk

# BALTIC SEA ACTIVITIES

Update of information Week 7

February 22 - 28, 2024

Next FOGA Info to be distributed, February 29, 2024

On behalf of Energinet 2 buoys have been deployed with a light a and yellow topmarking.

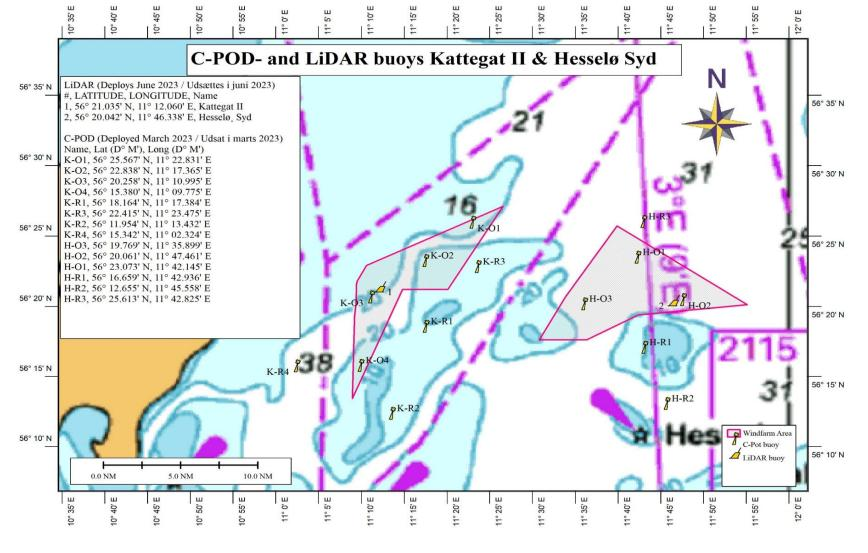
FOGA ApS has on basis of information received from offshore operators at the Baltic Sea prepared the following newsletter describing present activities:

on behan of Energinet 2 baoys have been deployed					
Station	Breddegrad Længdegra		Vanddybde		
	[°N]	[°E]	[m MVS]		
Kattegat II	56° 21,0348'	11° 12,0594'	20,8m		
KGII-1-LB	56,35058°	11,20099°			
Hesselø Syd	56° 20,0412'	11° 46,3374'	22,6m		
HS-1-LB	56,33402°	11,77229°			

The below mentioned lists shows the positions for the C-POD stations deployed in the area 1 - 4:

Тур	Name	Area	Lat (D°)	Long (D°)	Lat (D° M'	Long (D° M')
OWF	K-O1	Kattegat2	56,42612	11,380518	56° 25.567	11° 22.831' E
OWF	K-O2	Kattegat2	56,38063	11,289414	56° 22.838	11° 17.365′ E
OWF	K-O3	Kattegat2	56,33763	11,18325	56° 20.258	11° 10.995' E
OWF	K-O4	Kattegat2	56,25634	11,162913	56° 15.380	11° 09.775' E
Reference	K-R1	Kattegat2	56,30273	11,289738	56° 18.164	11° 17.384' E
Reference	K-R3	Kattegat2	56,37358	11,391245	56° 22.415	11° 23.475' E
Reference	K-R2	Kattegat2	56,19923	11,223871	56° 11.954	11° 13.432' E
Reference	K-R4	Kattegat2	56,25571	11,038729	56° 15.342	11° 02.324′ E
OWF	H-O3	Hesselø Syd	56,32948	11,598312	56° 19.769	11° 35.899' E
OWF	H-O2	Hesselø Syd	56,33435	11,791024	56° 20.061	11° 47.461′ E
OWF	H-01	Hesselø Syd	56,38455	11,702416	56° 23.073	11° 42.145′ E
Reference	H-R1	Hesselø Syd	56,27766	11,715596	56° 16.659	11° 42.936′ E
Reference	H-R2	Hesselø Syd	56,21092	11,759293	56° 12.655	11° 45.558' E
Reference	H-R3	Hesselø Syd	56,42688	11,713746	56° 25.613	11° 42.825' E

Тур	Name	Area	Lat (D°)	Long (D°)	Lat (D° M'	Long (D° M')
OWF	F-O1	Kriegers Flak II - N	55,22768	12,690192	55° 13.661	12° 41.412' E
OWF	F-O4	Kriegers Flak II - N	55,10812	12,704763	55° 06.487	12° 42.286' E
OWF	F-O3	Kriegers Flak II - N	55,13894	12,786561	55° 08.336	12° 47.194' E
OWF	F-O2	Kriegers Flak II - N	55,16774	12,710919	55° 10.065	12° 42.655' E
Reference	F-R2	Kriegers Flak II - N	55,10518	12,920309	55° 06.311	12° 55.219' E
Reference	F-R3	Kriegers Flak II - N	55,11517	12,551529	55° 06.910	12° 33.092' E
Reference	F-R1	Kriegers Flak II - N	55,23206	12,559632	55° 13.924	12° 33.578' E
Reference	F-R4	Kriegers Flak II - N	55,04585	12,668195	55° 02.751	12° 40.092' E
OWF	F-O5	Kriegers Flak II - S	54,85853	12,738946	54° 51.512	12° 44.337' E
OWF	F-08	Kriegers Flak II - S	54,91879	12,948089	54° 55.127	12° 56.885' E
OWF	F-07	Kriegers Flak II - S	54,89352	12,917329	54° 53.611	12° 55.040' E
OWF	F-06	Kriegers Flak II - S	54,90039	12,780795	54° 54.023	12° 46.848' E
Reference	F-R6	Kriegers Flak II - S	54,90191	12,672705	54° 54.114	12° 40.362' E
Reference	F-R8	Kriegers Flak II - S	54,8603	12,917251	54° 50.786	12° 55.965' E
Reference	F-R7	Kriegers Flak II - S	54,97153	12,943873	54° 58.292	12° 56.632' E
Reference	F-R5	Kriegers Flak II - S	54,809	12,667616	54° 48.540	12° 40.057' E



# **INFO 4.0**

# Denmark. The Baltic Sea. Bornholm NE. Gas leak. Restricted area.

Details **Until further notice**, due to obstructions on the seabed in connection with damage of the gas pipeline, **a restricted area** has been established within a distance of 1nm from positions 1) and 2). Anchoring, fishing and working on the seabed is not recommended in the area.

1) 55° 32.117'N - 015° 42.169'E

2) 55° 32.017'N - 015° 41.959'E

# Denmark. The Baltic Sea. Bornholm SE. Gas leak. Restricted area.

Details **Until further notice**, due to obstructions on the seabed in connection with damage of the gas pipeline, **a restricted area** has been established within a distance of 1nm from positions 1) and 2). Anchoring, fishing and working on the seabed is not recommended in the area.

1) 54° 52.623'N - 015° 24.529'E

This newsletter and infochart has been prepared on request from the operators in the Baltic Sea/Inner Danish waters and is distributed via E-mail to all fishing vessels and interested parties around the Baltic Sea. Please also visit FOGA's website www.foga.dk. E-mail fish.info@foga.dk to subscribe or unsubscribe. Please also notice that the size of the newsletter as a pdf file is approx. 1 mb.